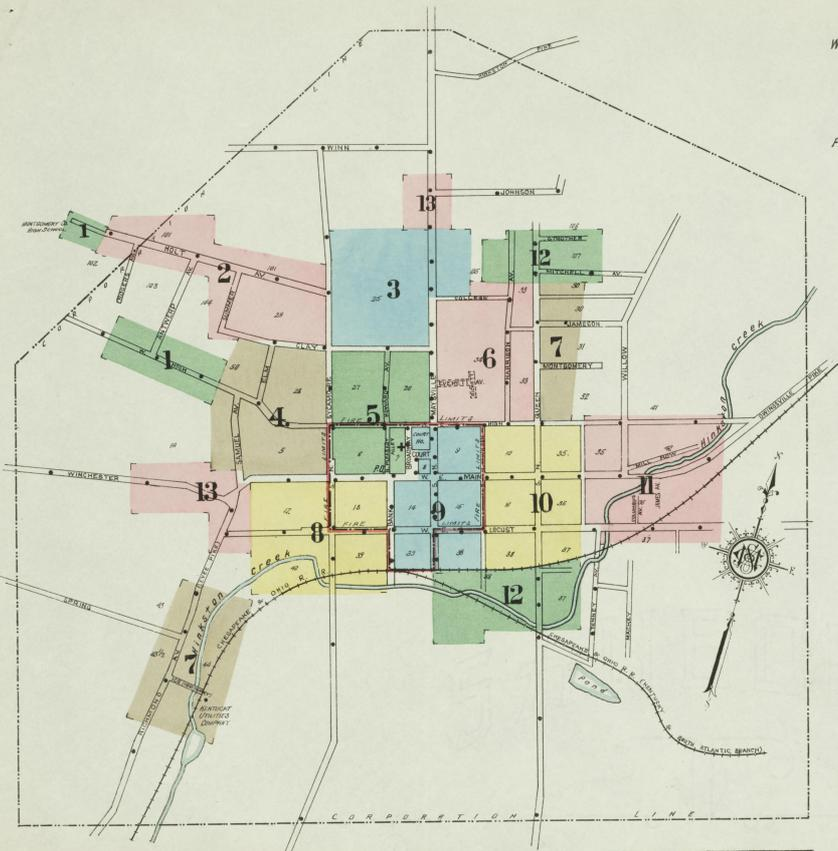




WATER FACILITIES--
Water works owned by Kentucky Utilities Co. Standpipe system...
FIRE DEPT.--
Volunteer 12 men 1 paid chief 1 paid driver 1 horse...
Following streets brick paved: W. Main, E. Main from Mausville to Wilson...

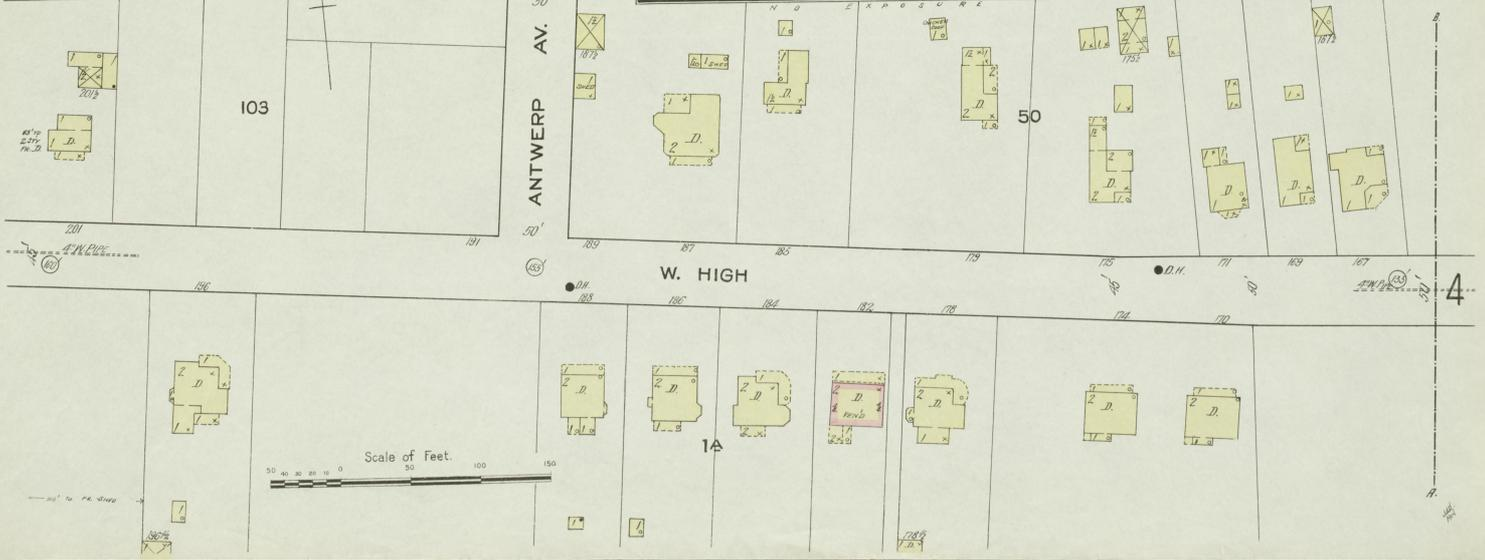
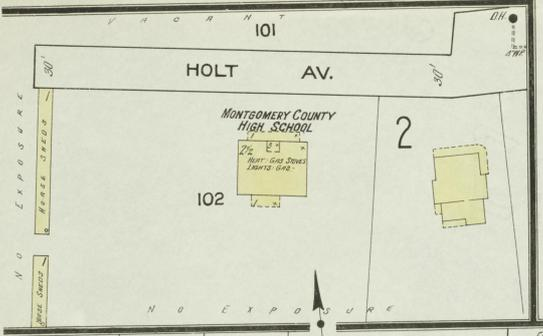


INDEX

Table with columns: STREETS, SHEET, and ADDRESS. Lists streets like Main, W., Antwerp, Bank, Broadway, etc., and their corresponding sheet numbers and addresses.




KEY
METAL CORNICE
METAL GUTTER
...
INDICATE RELATIVE HEIGHTS



Scale of Feet. 0 50 100 150

APR. 1914.
MT. STERLING
KY.



3

APR. 1914.
MT. STERLING
Ky.

6

COLLEGE



6

105

N. MAYSVILLE

13

5

CLAY

25

Scale of Feet.

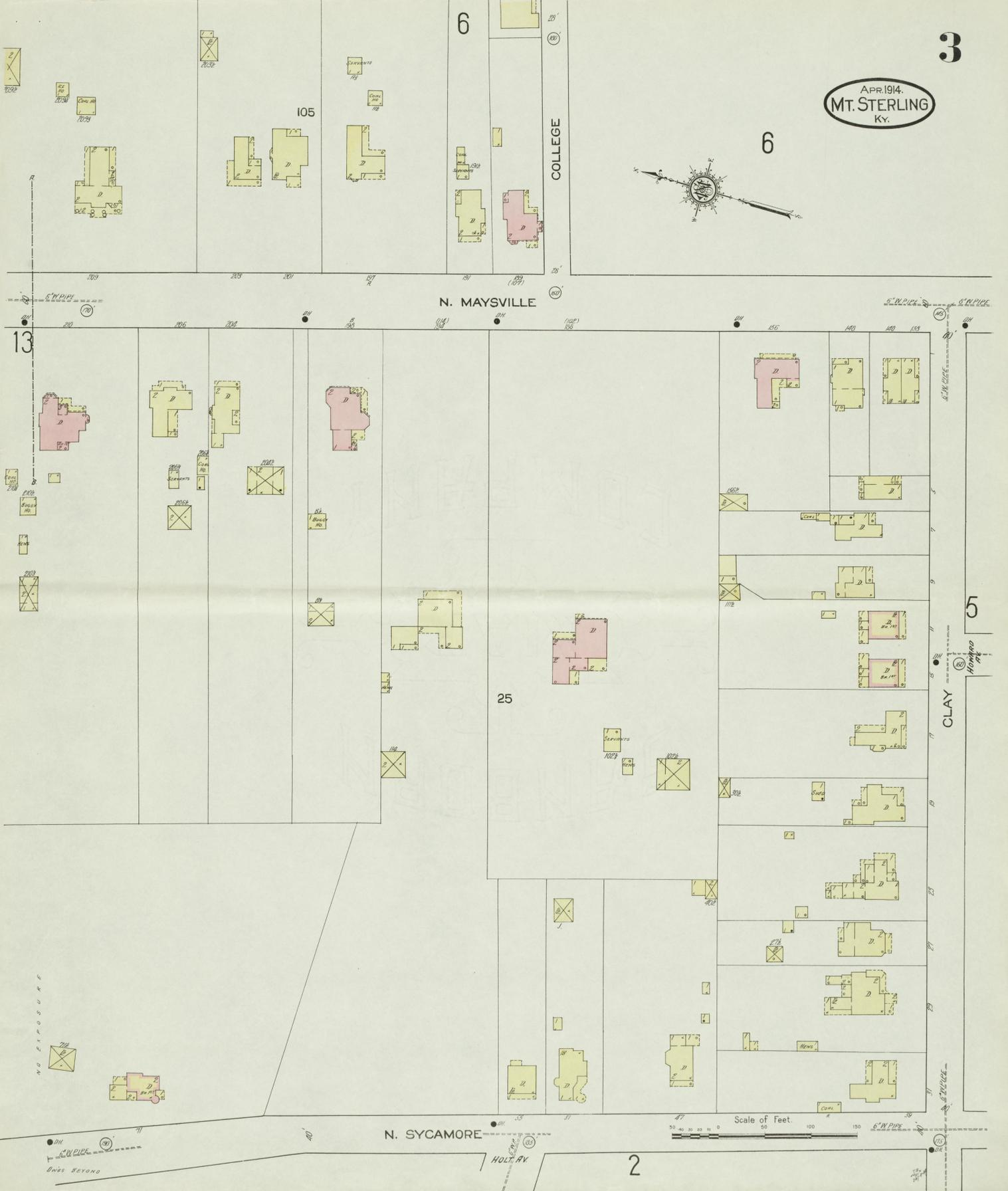


N. SYCAMORE

HOLT AV

2

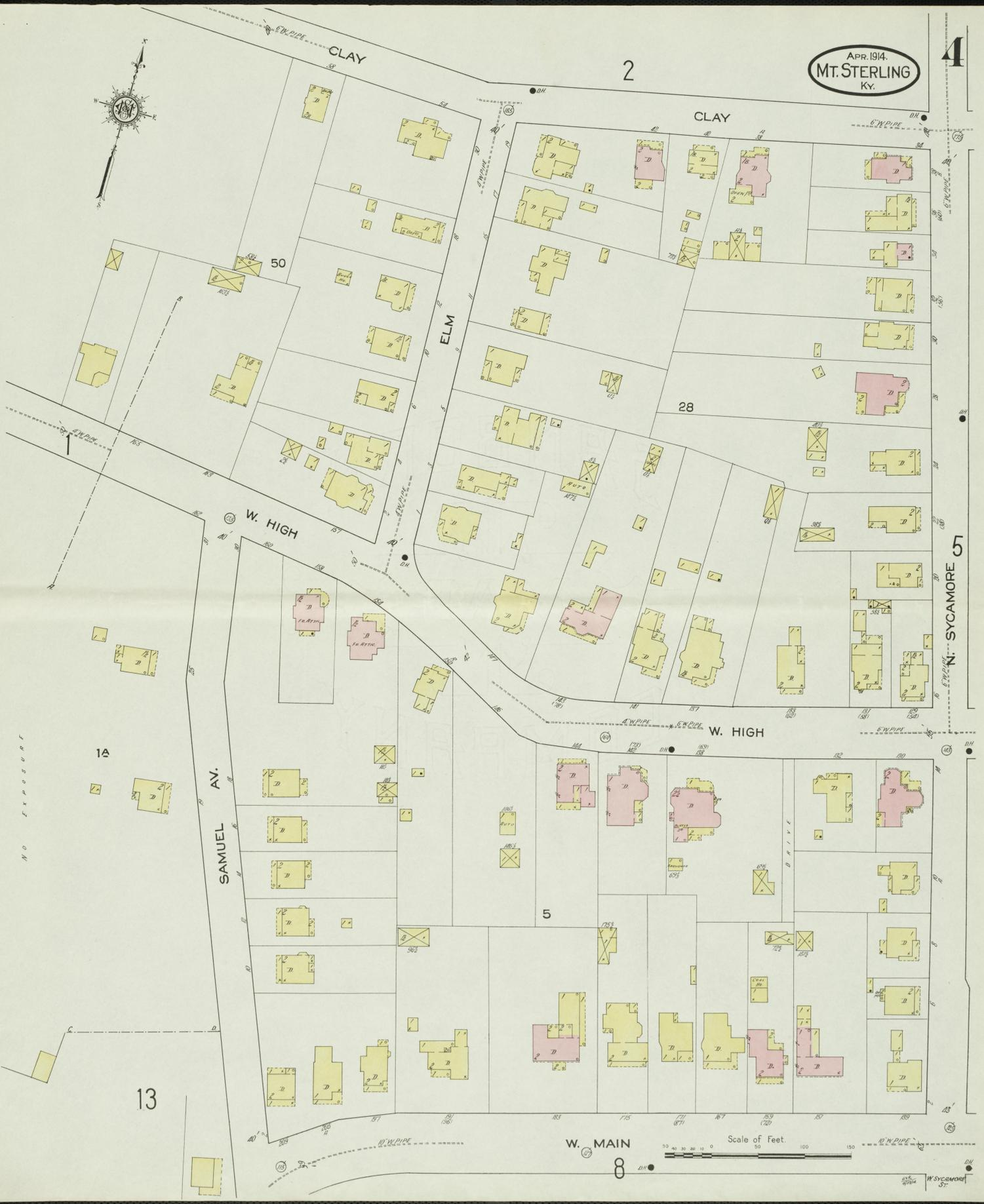
ONES BEYOND





APR. 1914.
MT. STERLING
KY.

4



5

8

Scale of Feet.
0 50 100 150

NO EXPOSURE

W. Sycamore St.

APR. 1914.
MT. STERLING
KY.

3

5

CLAY

HOWARD AV.

N. MAYSVILLE

N. SYCAMORE

W. HIGH

E. HIGH ST.

W. MAIN

BROADWAY

N. PLEASANT ALLEY

S. SYCAMORE ST.

Bank St.



Scale of Feet.
50 100 150



6

APR. 1914
MT. STERLING
KY.

7

MONTGOMERY ST.

12

COLLEGE

3

105

PUBLIC SCHOOL

HIGH SCHOOL



HARRISON AV.

N. QUEEN

3

5

N. MAYSVILLE

34

EVERETT AV.
STREET LINE NOT DEFINED

RICKETT ST.
STREET LINE NOT DEFINED

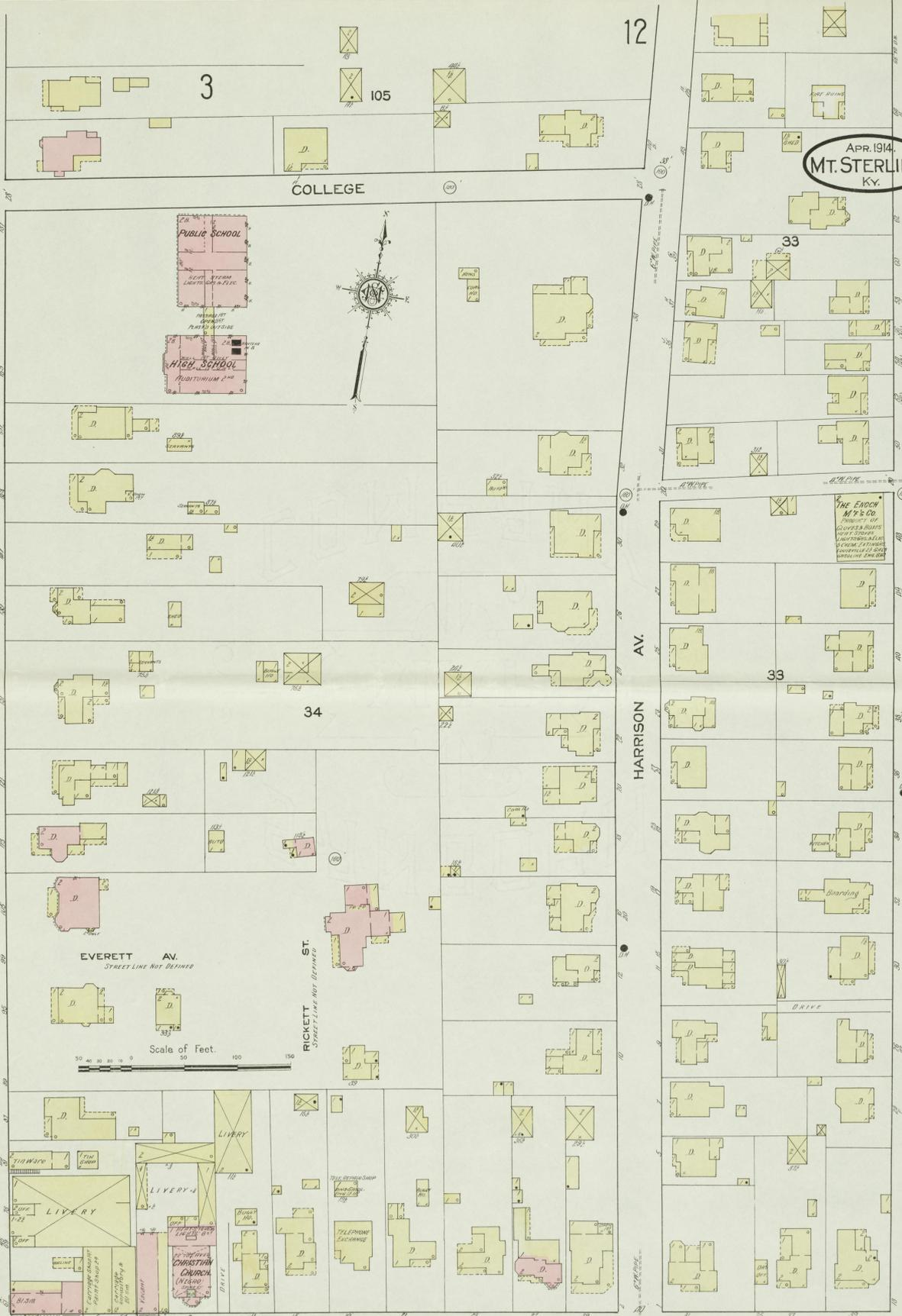
Scale of Feet.
0 10 20 30 40 50 100 150

CHRISTIAN CHURCH

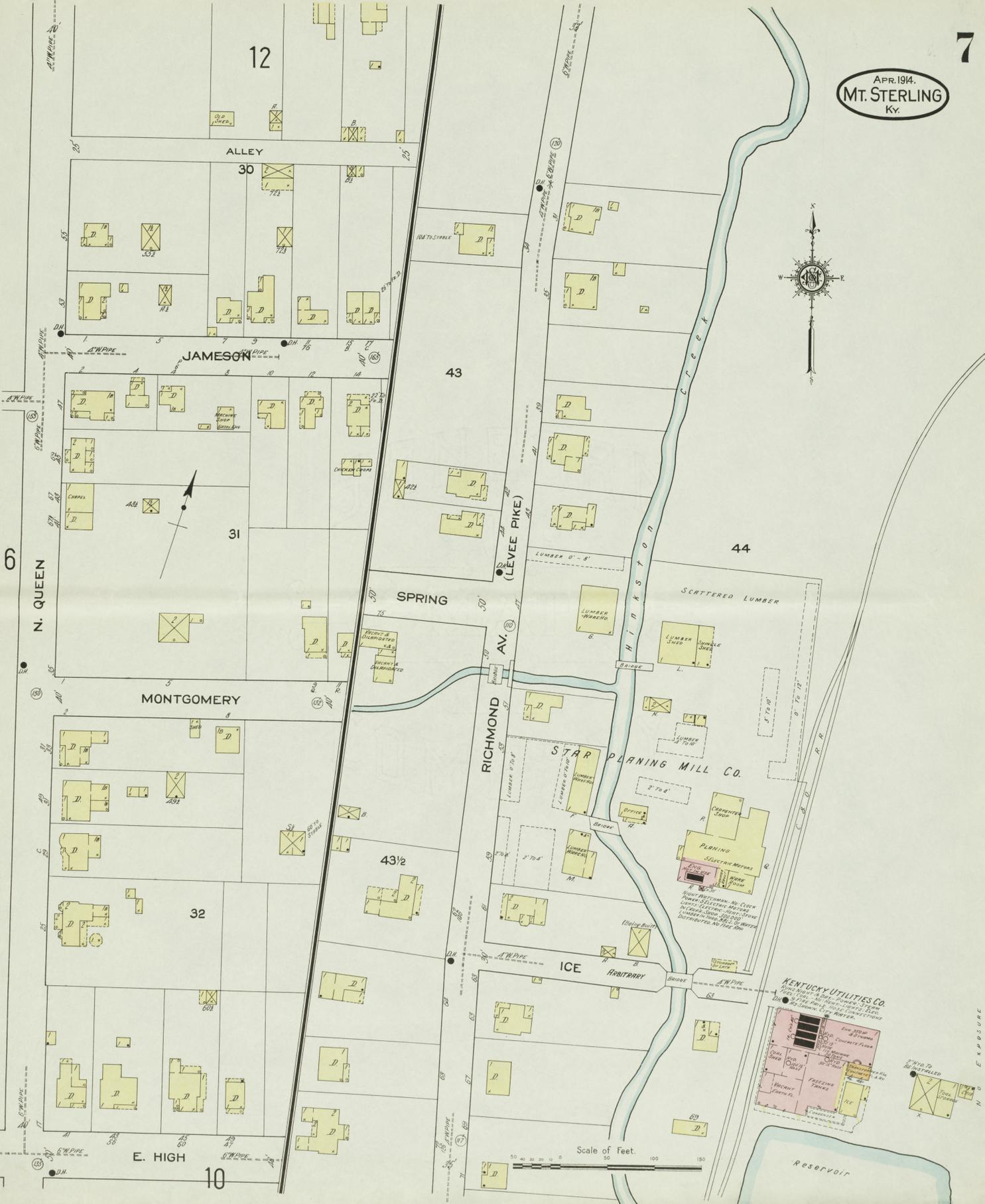
9

E. HIGH

10



APR. 1914.
MT. STERLING
KY.



6

N. QUEEN

12

ALLEY

30

JAMESON

43

SPRING

RICHMOND AV. (LEVEE PIKE)

44

MONTGOMERY

43 1/2

32

E. HIGH

10

Scale of Feet.

Reservoir

STAR PLANING MILL CO.

KENTUCKY UTILITIES CO.

N. S. E. P. S. U. R. E.

APR. 1914.
MT. STERLING
Ky.

BANK

APRIL 1914

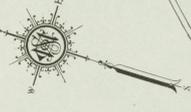

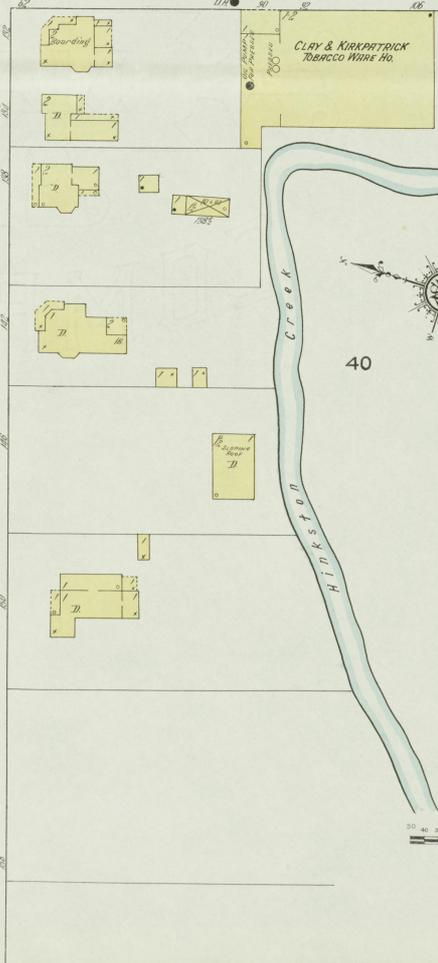
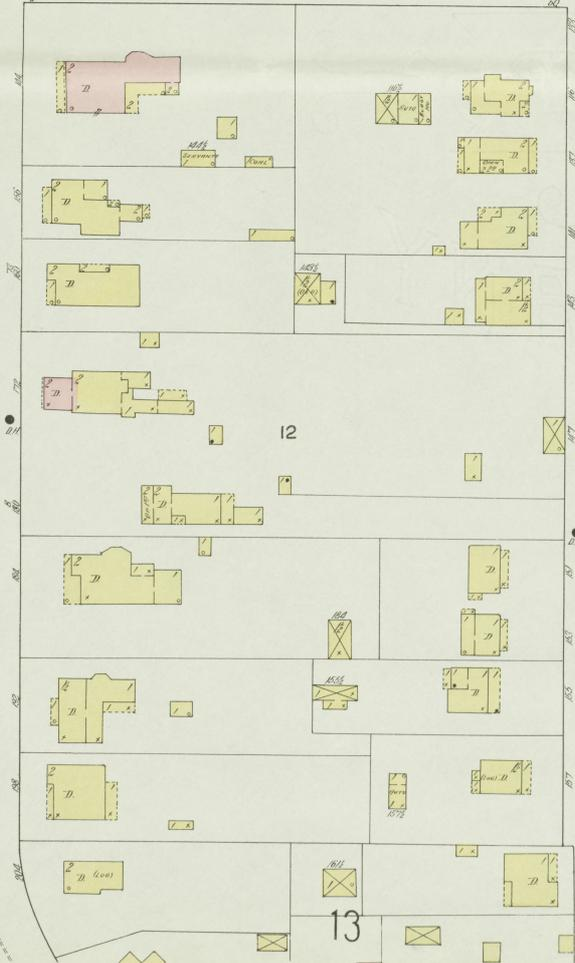
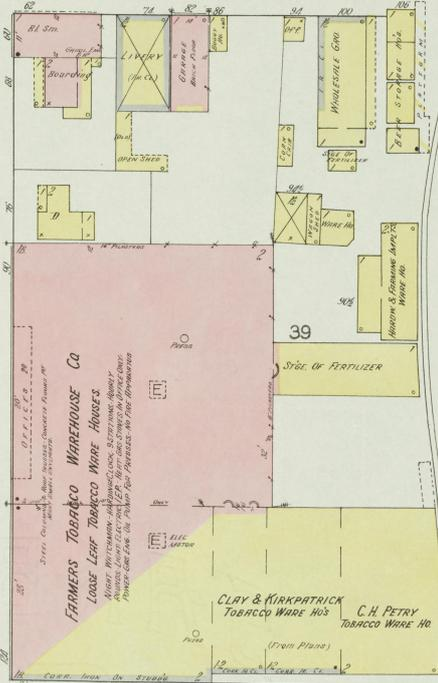
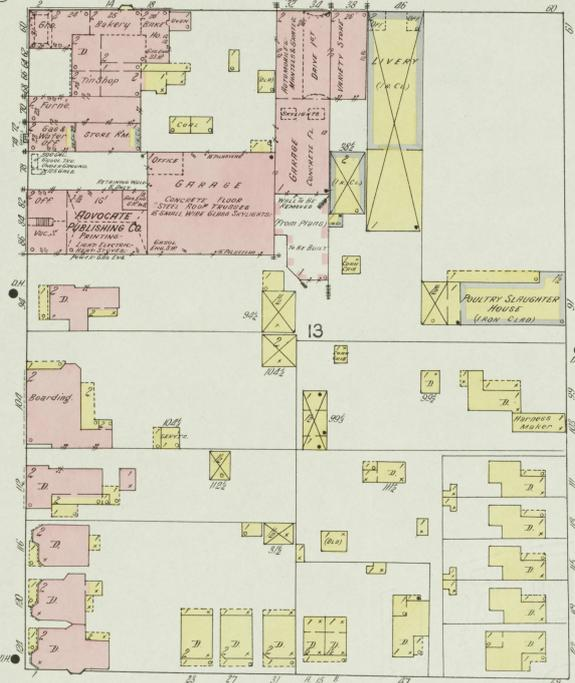
5

W. MAIN

4

W. LOCUST

S. SYCAMORE



8

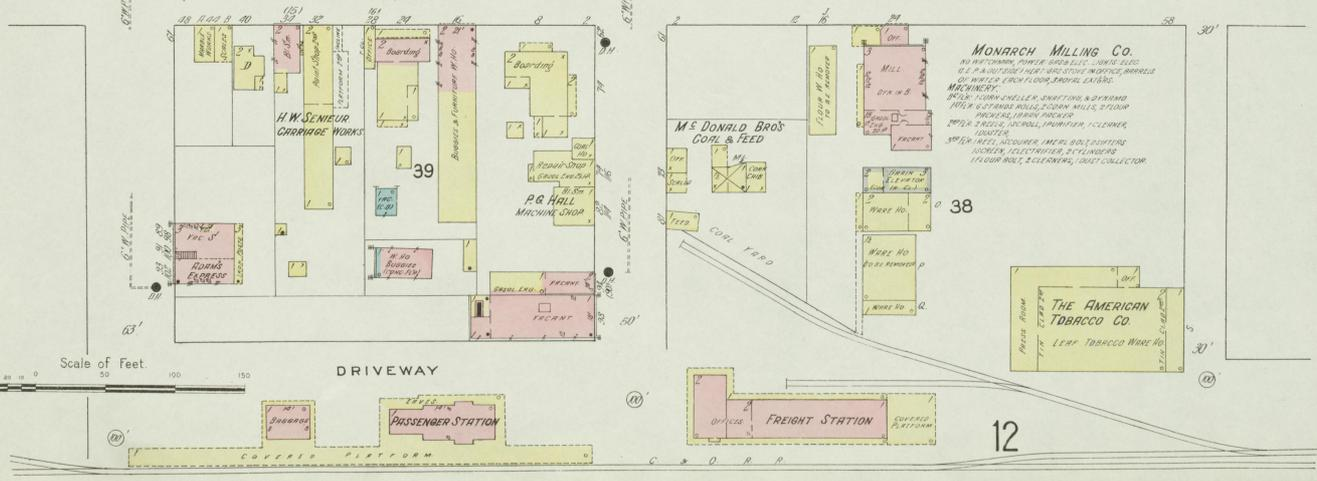
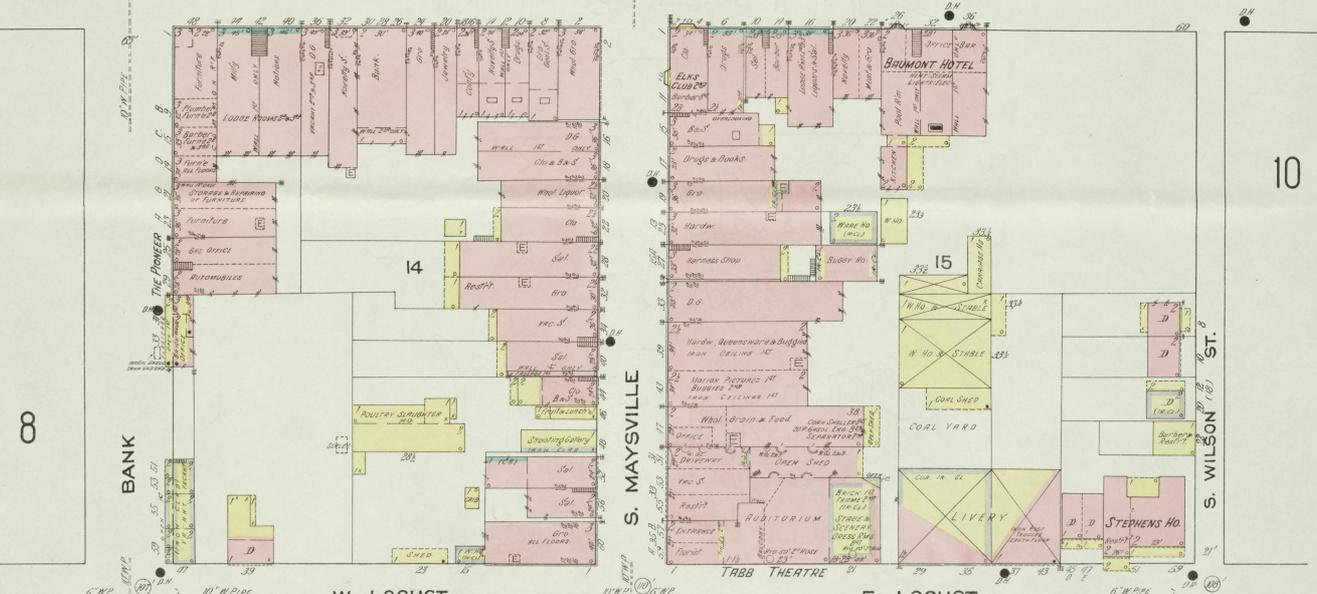
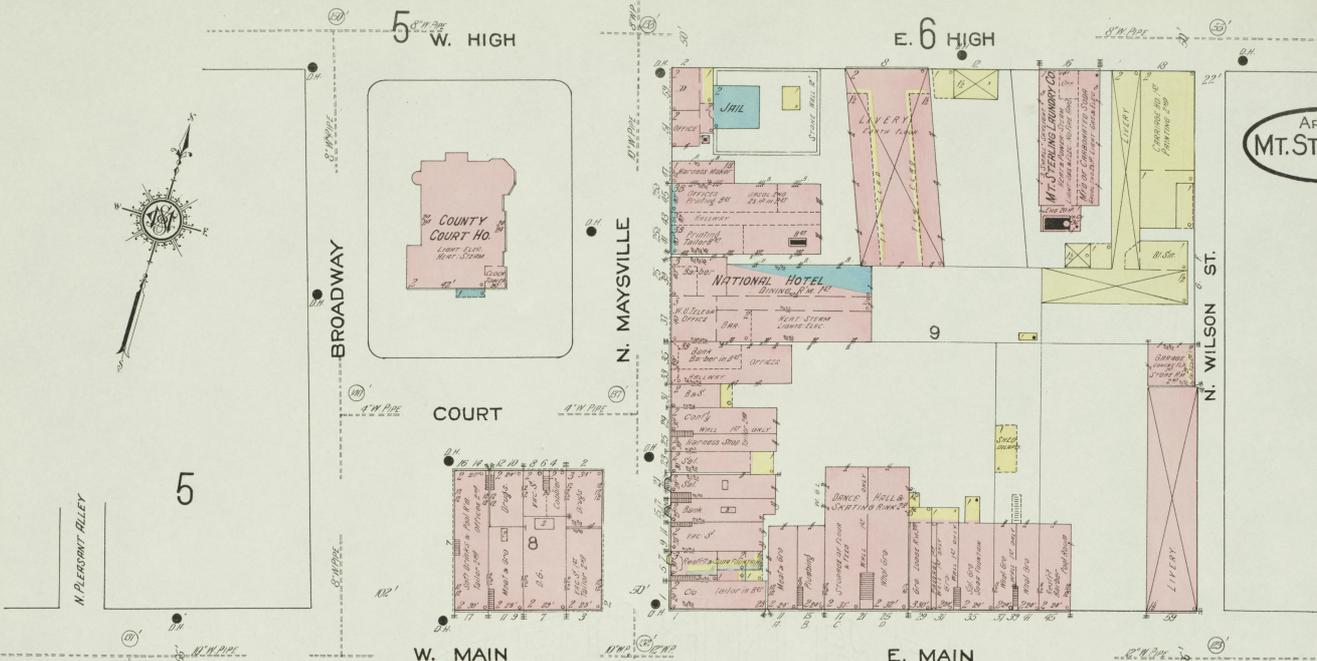
HINDSTON CREEK

INDIAN CREEK COAL & FEED CO.
COAL YARD
CORN COAR

505
1914



APR. 1914.
MT. STERLING
Ky.



Scale of Feet.
0 50 100 150

9

10

12

HARRISON AV.

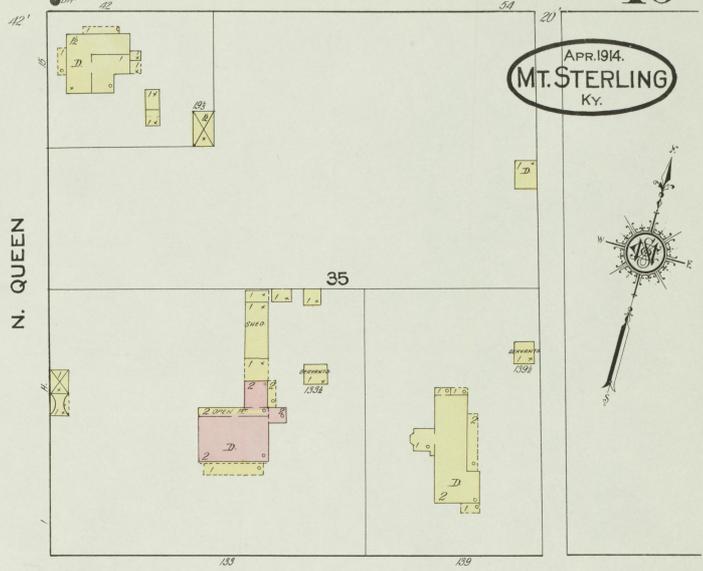
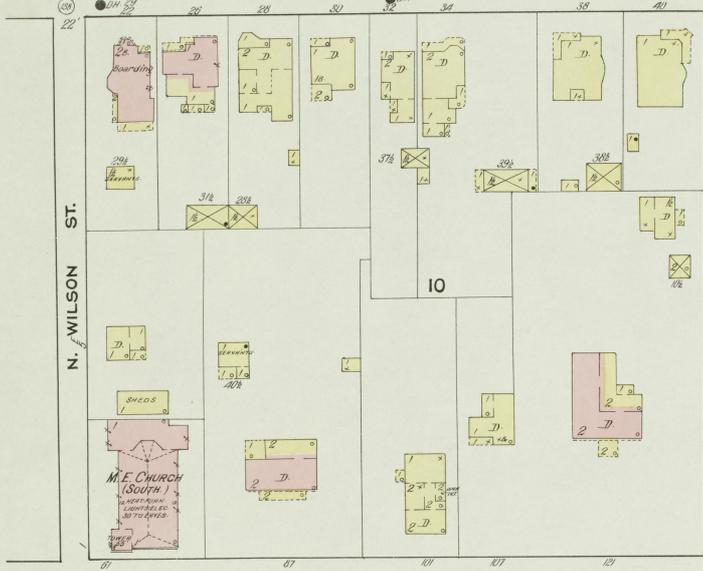
6

E. HIGH

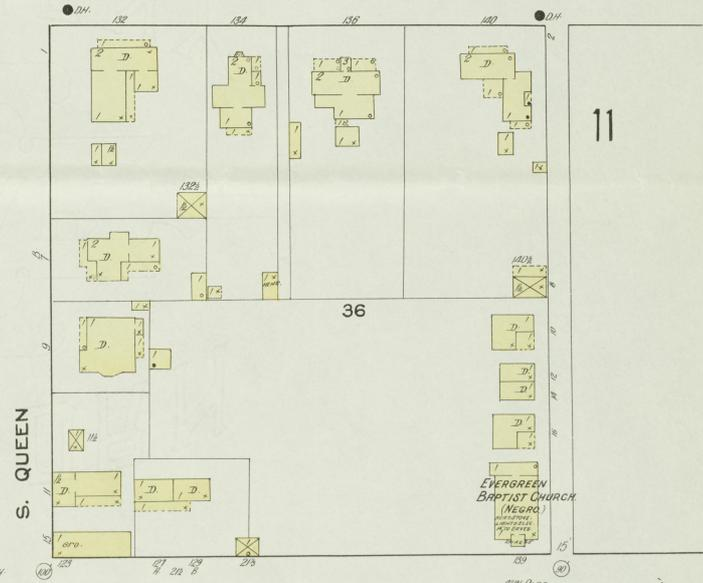
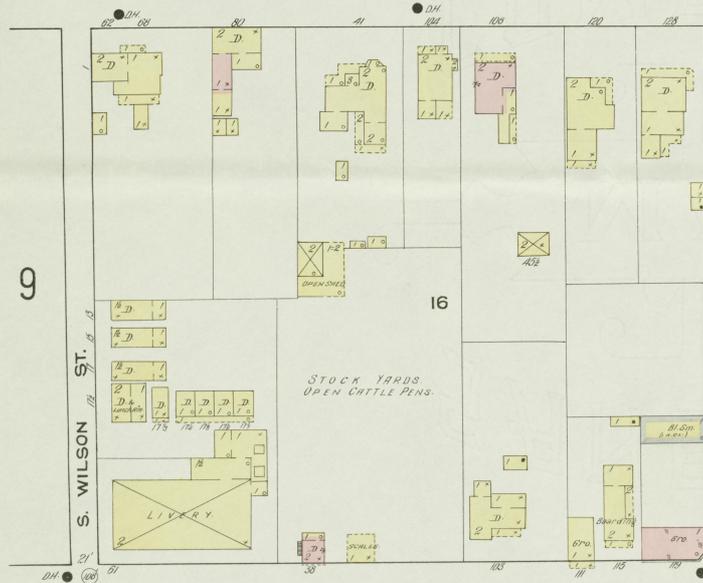
7

10

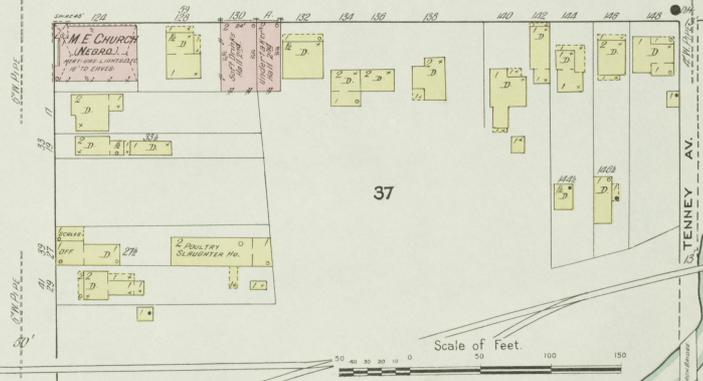
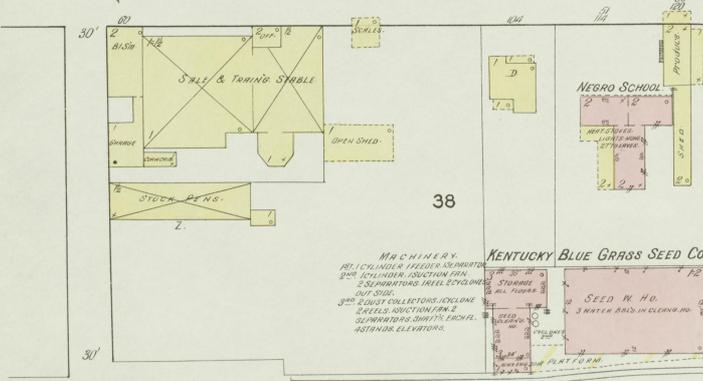
APR. 1914.
MT. STERLING
KY.



E. MAIN



E. LOCUST



Scale of Feet
0 50 100 150

12

STENNEY AV.

APR. 1914.
MT. STERLING
KY.

CLIMAX MILL CO.
JAMES KENNEDY, PROP'R
(NOT IN OPERATION)

MACHINERY
#1 - FLOUR PICKER - MEAL PICKER - SAW PICKER
#2 - FLOURS STAMPS & ROLLERS - ESSELS STAMPS & ROLLERS
#3 - BELLS - FLOUR CRACKERS
#4 - PULVER - PUMPS - ESCROWERS - SMUTTER
#5 - FLOUR COLLECTOR - SCANNERS
#6 - FLOUR BLENDER - DOWN DUCKER
#7 - FLOUR PANS

OWINGSVILLE
PIKE

TOBACCO BARN

JAMES AV.

36

COLUMBUS AV.

E. LOCUST

37

WILLOW

NEGRO CHURCH

E. MAIN


35

FENNEY AV.

STANDARD OIL CO.

10

Scale of Feet.



41

E. HIGH

32

NOT NAMED

D. BERNA

II

Tobacco Plant No. 87000

E. HIGH

41

CLIMAX

WILLOW

42

OWINGSVILLE

PIKE

TOBACCO BARN

JAMES AV.

36

COLUMBUS AV.

E. LOCUST

37

WILLOW

NEGRO CHURCH

E. MAIN

35

FENNEY AV.

STANDARD OIL CO.

10

Scale of Feet.

50 100 150

Compass rose

41

E. HIGH

32

CLIMAX

WILLOW

42

OWINGSVILLE

Pond

CLIMAX

WILLOW

42

OWINGSVILLE

PIKE

TOBACCO BARN

JAMES AV.

36

COLUMBUS AV.

E. LOCUST

37

WILLOW

NEGRO CHURCH

E. MAIN

35

FENNEY AV.

STANDARD OIL CO.

10

Scale of Feet.

50 100 150

Compass rose

41

E. HIGH

32

CLIMAX

WILLOW

42

OWINGSVILLE

PIKE

12

APR. 1914.
MT. STERLING
Ky.

37

S. QUEEN

STROTHER

106

107

MITCHEL

30

7

10

LUMBER WARE
RD

PLANNING MILL
COOPER SHOP

MCCORMICK LUMBER CO.
LUMBER PILE
LUMBER SHED
OPEN LUMBER SHED
LUMBER SHED

38

N. QUEEN

33

HARRISON AV.

S. WILSON

6

105

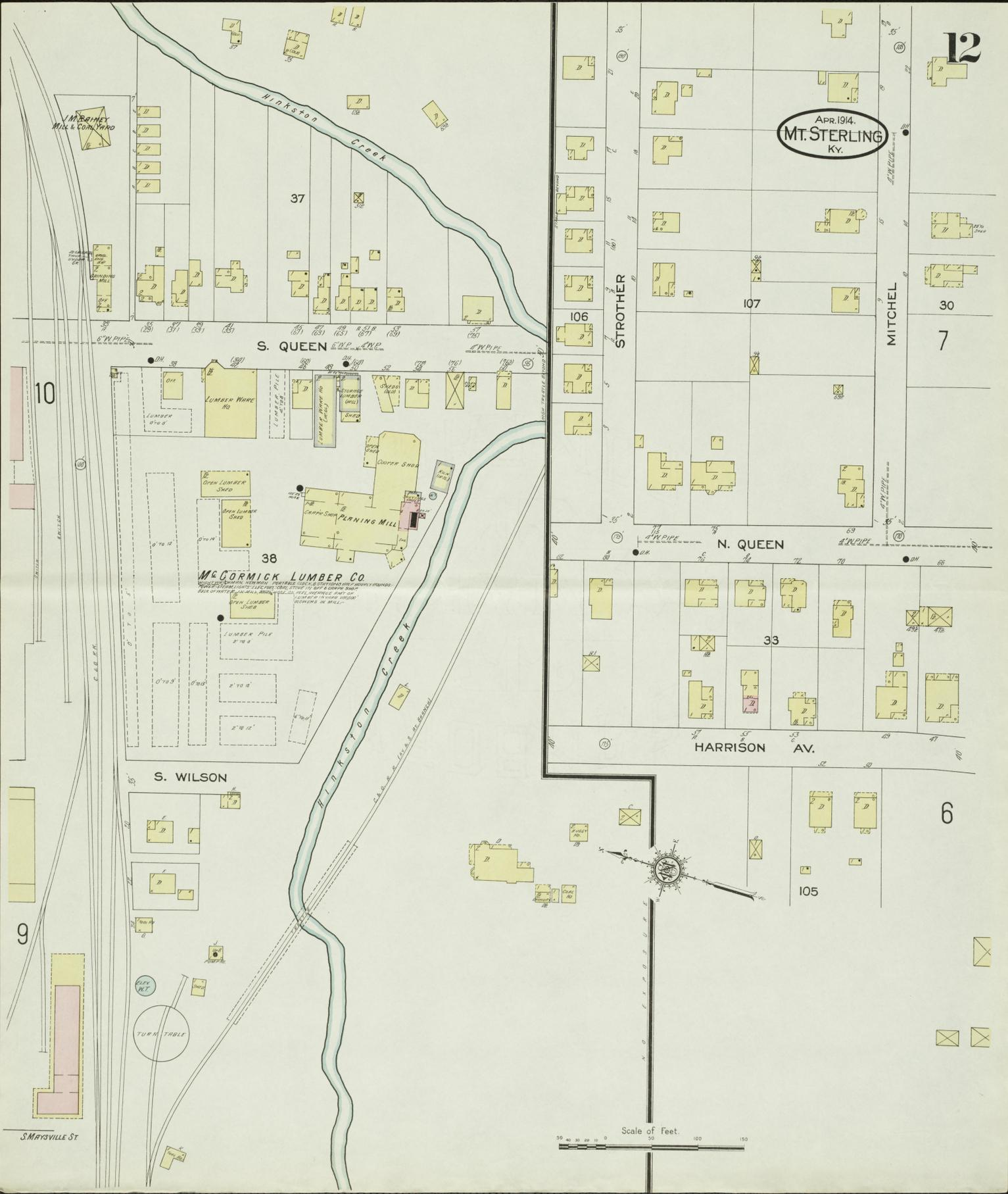
9

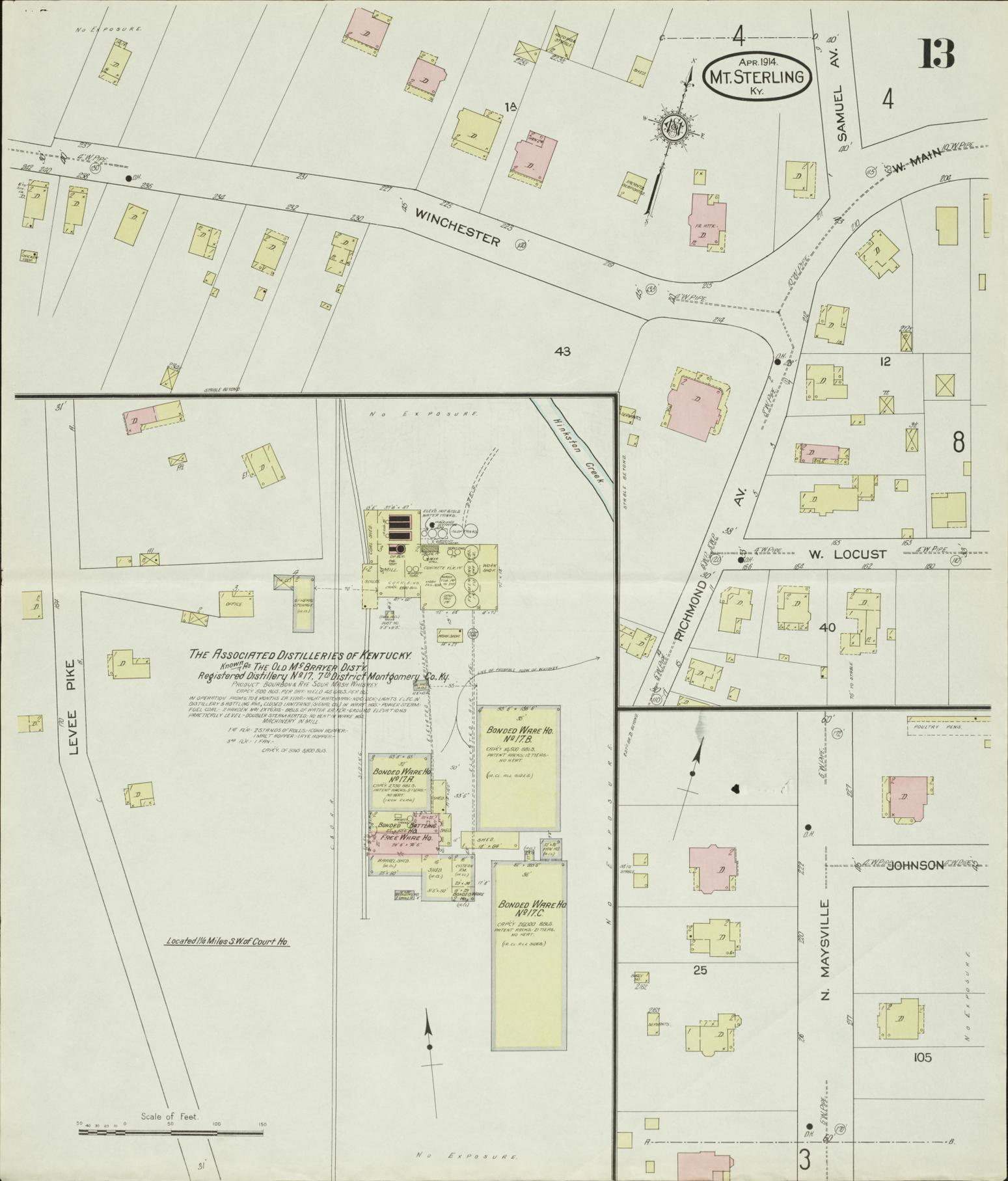
TURN TABLE

S. MAYSVILLE ST



Scale of Feet.
50 100 150





APR. 1914.
MT. STERLING
 Ky.

13

4

WINCHESTER

SAMUEL AV.

8

W. LOCUST

40

RICHMOND AV.

LEVEE PIKE

The Associated Distilleries of Kentucky
 known as **The Old M^{rs} Brayer Dist^y**
 Registered Distillery No. 177, 7th District, Montgomery Co. Ky.
 Product Bourbon & Rye, 50% Grain Alcohol.
 Capacity 500,000 gal. per day. Yield 400,000 gal. per day.
 In operation from 18 months to 2 years. Night and day. No. 100. Lights 2,000.
 Distillery building and cooled condenser 100,000 gal. in water. 1000-hp. steam.
 Fuel coal. 200,000 lbs. per day. 100,000 gal. water for cooling. 100,000 gal. water.
 Practically level. Double steam heated. 100,000 gal. water.
 Machinery in mill.
 14 ft. pl. 25 stands of rolls. 1000-hp. roller.
 34 ft. pl. 1 ft. 10 in. roller.
 Capacity of bins 300,000 gal.

BONDED WAREHOUSE
 No. 177B
 CAPACITY 100,000 GALS.
 INTERIOR WOOD-CEILING.
 NO HEAT.
 (EX. CL. ALL SIDES.)

BONDED WAREHOUSE
 No. 177A
 CAPACITY 100,000 GALS.
 INTERIOR WOOD-CEILING.
 NO HEAT.
 (EX. CL. ALL SIDES.)

BONDED DISTILLING
 No. 177C
 CAPACITY 100,000 GALS.
 INTERIOR WOOD-CEILING.
 NO HEAT.
 (EX. CL. ALL SIDES.)

BONDED WAREHOUSE
 No. 177C
 CAPACITY 100,000 GALS.
 INTERIOR WOOD-CEILING.
 NO HEAT.
 (EX. CL. ALL SIDES.)

JOHNSON


N. MAYSVILLE

25

105

3

Scale of Feet.



No Exposure.